Living on the edge SOUTH ESTONIA

Triin Lääne

LAG Tartu Rural Development Association

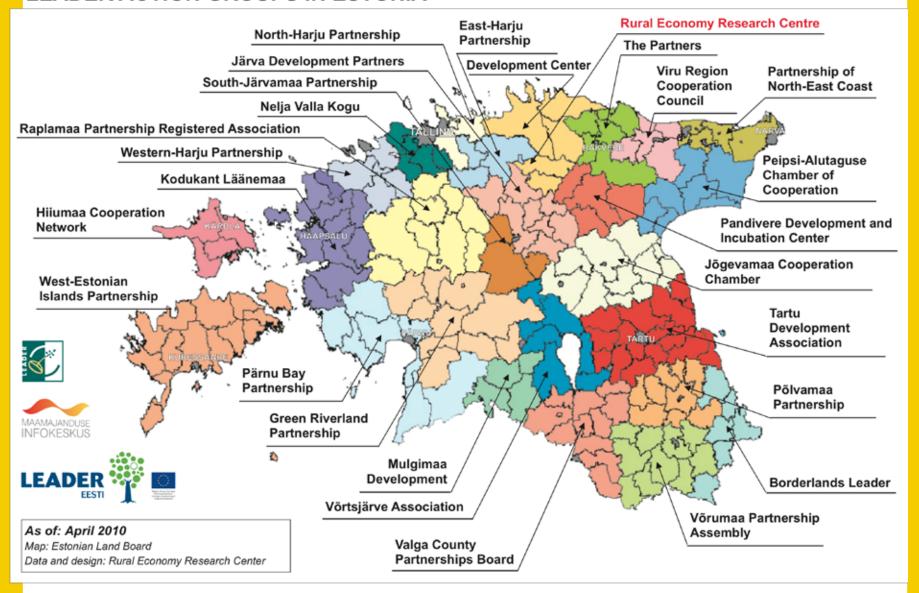
Project manager







LEADER ACTION GROUPS IN ESTONIA






What is this project about?



■







Project name – South Estonia "Living on the edge"

The purpose of the project:

- To strengthen the regional identity of South Estonia;
- To raise awareness about the area and attract new visitors.

The project focuses primarily on the development of new tourism products and services and creation of cooperation networks.



Our values:

- well-preserved nature,
- rich cultural heritage and national traditions,
- local food,
- unique natural products,
- economical and sustainable lifestyle
- health and active holidays.

Project partners

11 official partners:

- 7 LAGs from South Estonia
- towns of Tartu, Valga and Mustvee
- National Geographic Estonia (NG)

• Involved:

- South-Estonian tourism developers
- EAS (Enterprise Estonia)
- LAG from East Groningen in the Netherlands



Project partners





























Tartumaa Arendusselts











Project activities:

- Announcing and carrying out an **idea competition** to find places worth discovering December 2012–January 2013;
- Creation, transportation and installation of yellow windows and information boards – March 2013–June 2013;
- The **project opening ceremony** in Tartu (cultural program, a festive reception at the Tartu Centre for Creative Industries and a field trip in South Estonia) 20.- 21. of June 2013;
- •Opening campaign (NG articles, prints, homepage, cards and other information materials) March 2013–September 2014:

Project activities:

- Creation of tourism route of South Estonia (route of yellow windows)
- Video and photo contest for local people and professionals;
- •Foreign marketing to target markets: Latvia, Lithuania, Finland, Russia, Holland, Germany


















Tartu Kaubamaja III korrusel

Sven Začeki loodusfotode näitus



www.visitsouthestonia.com







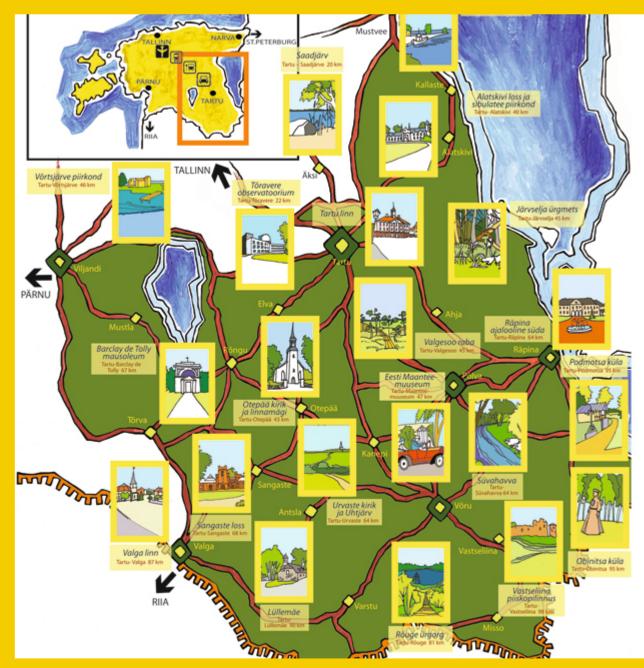






₹









Locations of the National Geographic Yellow Windows in Estonia:

- Tartu County: Tartu city, Alatskivi Castle and the Onion Route, Lake Saadjärv, Tõravere Observatory, Järvselja oldgrowth forest
- Valga County: Valga town, Barclay de Tolly mausoleum, Sangaste Castle, Otepää church and hill fort, Lüllemäe
- Võru County: Vastseliina Episcopal Castle, the ancient valley of Rõuge, Urvaste church, Lake Uhtjärv, Obinitsa village
- Põlva County: the historic centre of Räpina, Podmotsa village, Süvahavva village, the Estonian Road Museum, Valgesoo bog
- Viljandi County: Lake Võrtsjärv region
- Jõgeva County: Mustvee town on the shore of Lake Peipus
























See youinSouth Estonia!

Thankyou!

Triin Lääne, triin@tas.ee www.visitsouthestonia.com

